geometer® SCOUT

Rugged field computer for an agronomist

Digital farming device









PORTABLE GPS DEVICE

Completely **hermetic body**

Industrial rubber covering

100% protection from the dust







ACCURATE MEASURING OF THE AREA

Has built-in **GPS/GLONASS** receiver

Supports work with external receivers of any level of accuracy from decimeter up to centimeter







CONNECTION type: Bluetooth or USB

Improves satellite signal reception up to 30%, which leads to more accurate measurement on a free signal.





CONNECTION type:

Bluetooth

DGPS level receiver. Average positioning accuracy 50-70 cm on a free signal.





CONNECTION type: Bluetooth

Average positioning accuracy 50-70 cm on a free signal.

RTK accuracy - 1 cm (up to 5 km baseline length)*



*Correction signal is required from base station or paid service for RTK.



CONNECTION type: Bluetooth (USB option)

Dual-frequency GNSS RTK receiver.

Centimeter accuracy for any work. *



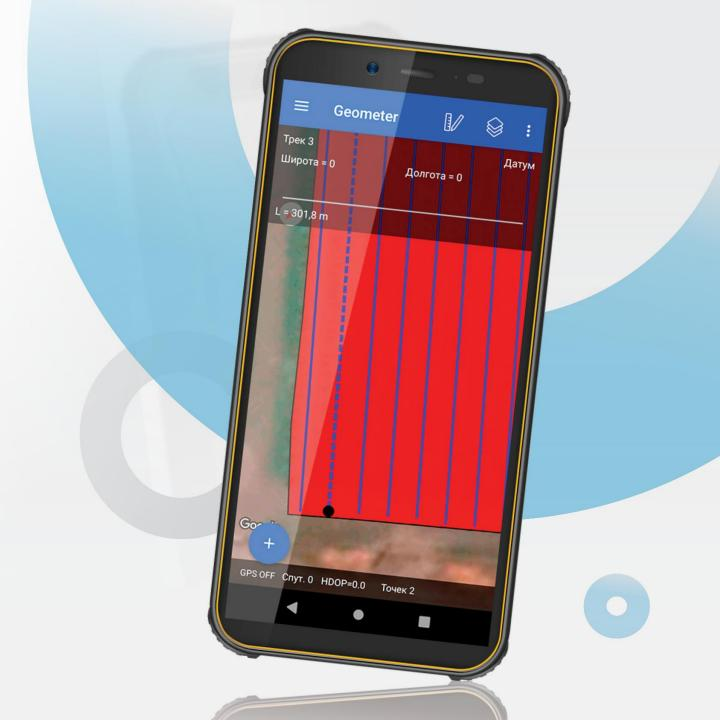




ACCURATE MEASURING OF THE DISTANCES

Measurement of distance between specified points and objects

Adding lines in the specified direction and length

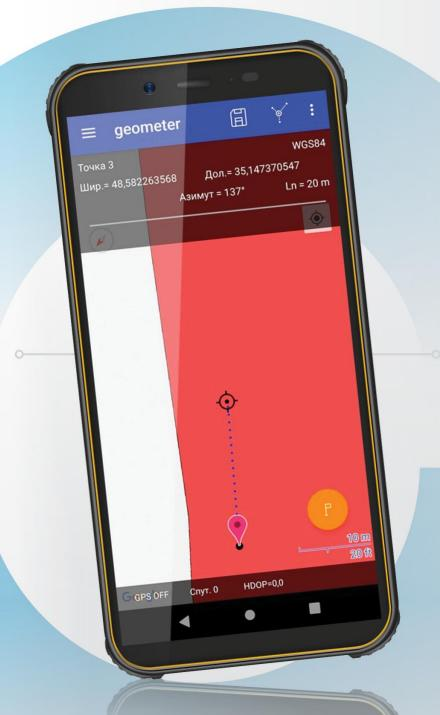






ACCURATE WAYPOINTS

Measuring of direction and the length between the waypoints in real time



High-accuracy mapping of the points in a manual mode.

geometer® SCOUT


MAIN FUNCTIONS

An unlimited number of points, fields, records

Cutting of unproductive areas

Dividing fields into small areas

Calculating points in averaging mode



HDOP accuracy filter

Creating of any figures, embedding circles

Route to the selected point or field

Import and Export of kml, shp, kmz, csv, txt files

Text notes for waypoints, photo-notes

Data sync with the cloud service agroprofile.com

VEGETATION INDEX ALWAYS IN HAND

Displaying satellite images in the NDVI infrared spectrum

Index indicator NDVI






SOIL COMPACTION MAPS

Measuring soil compaction with connected digital penetrometer

Linking data to coordinates, mapping of soil heterogeneity at depth up to 60 cm







SOIL HEALTH MAPS

Measurement of soil humidity, temperature, acidity with any manual analyzers and tools

Linking data to coordinates, mapping of soil conditions







Cloud Synchronization

All fields in one place

The history of field processing

Fields synchronization and exchange data between colleagues with the service of agroprofile.com

